Multi-scale Semantic Prior Features Guided Deep Neural Network for Urban Street-view Image Inpainting

Jianshun Zeng, Wang Li, Yanjie Lv, Shuai Gao, YuChu Qin

Abstract-Street-view image has been widely applied as a crucial mobile mapping data source. The inpainting of street-view images is a critical step for street-view image processing, not only for the privacy protection, but also for the urban environment mapping applications. This paper presents a novel Deep Neural Network (DNN), multi-scale semantic prior Feature guided image inpainting Network (MFN) for inpainting street-view images, which generate static street-view images without moving objects (e.g., pedestrians, vehicles). To enhance global context understanding, a semantic prior prompter is introduced to learn rich semantic priors from large pre-trained model. We design the prompter by stacking multiple Semantic Pyramid Aggregation (SPA) modules, capturing a broad range of visual feature patterns. A semantic-enhanced image generator with a decoder is proposed that incorporates a novel cascaded Learnable Prior Transferring (LPT) module at each scale level. For each decoder block, an attention transfer mechanism is applied to capture long-term dependencies, and the semantic prior features are fused with the image features to restore plausible structure in an adaptive manner. Additionally, a background-aware data processing scheme is adopted to prevent the generation of hallucinated objects within holes. Experiments on Apolloscapes and Cityscapes datasets demonstrate better performance than state-of-the-art methods, with MAE, and LPIPS showing improvements of about 9.5% and 41.07% respectively. Visual comparison survey among multi-group person is also conducted to provide performance evaluation, and the results suggest that the proposed MFN offers a promising solution for privacy protection and generate more reliable scene for urban applications with street-view images.

Index Terms—Urban Street-view, Image Inpainting, Deep Neural Network (DNN), Generative Adversarial Network (GAN)

I. INTRODUCTION

treet-view images contain rich details of urban scenes and are important carriers for the effective expression of geographic information. In recent years, optical sensors and image understanding approaches powered by Artificial Intelligence (AI) have been widely adopted for data acquisition and processing in urban environments, especially with the rapid development of autonomous driving (AD)

Manuscript submitted September 03, 2023; This work was supported by Hundred Talents Program of the Chinese Academy of Sciences, E03302030D. (Corresponding author: Yuchu Qin.)

Jianshun Zeng is with Key Laboratory of Digital Earth Science, Aerospace Information Research Institute, Chinese Academy of Sciences, Beijing 100094, China, also with the School of Electronic, Electrical and Communication Engineering, University of Chinese Academy of Sciences, Beijing 100049, China (e-mail: zengjianshun21@mails.ucas.ac.cn).

vehicles, video surveillance, online mapping services, the data volume of street-view images has experienced exponential growth. The large volume datasets facilitated the development of learning-based AI algorithms, including perception, scene parsing[4, 5], and planning[6, 7]. Although the rich datasets are useful in various applications such as environment management and urban planning, there are still major issues, e.g. moving object occlusion and privacy concerns in public areas, which would significantly reduce the data quality and availability in real applications. The privacy issue means that it is necessary to protect sensitive information (e.g., human faces, vehicle license plates) in public areas, the occlusion issue is related to the availability of image data in mapping services, as the region of interest may be occluded by distracting objects. The traditional approach to pre-processing involves applying blur to sensitive patches within street-view images. However, this method neglects the challenge posed by occlusion from moving objects. An integrated approach is greatly desired, as it can effectively eliminate both identity-related information and moving objects from street-view images in tandem. This results in images with minimized privacy implications and intermittent objects, which can then be utilized for further applications.

Image inpainting aims to effectively restore missing regions of damaged images with relevant visual content, which has been widely applied in various vision tasks, including image editing, object removal, and old photo restoration[8]. The image inpainting algorithms either fill the hole by matching similar patches within the image using rule-based methods[9] or synthesize missing content by training on a large corpus of images in learning-based methods[10-13]. Recently, the rising of deep feature learning[14] and generative adversarial learning[11] has significantly advancing the field of image inpainting. This process has led to the creation of visually plausible and impressive results on various datasets (e.g., natural images and human faces). Image inpainting approaches would be promising solutions to solve the issues by replacing the areas of moving objects with a realistic background.

Generally, street-view datasets capture images in diverse and intricate urban scenes with different spatial structures, objects, and environmental settings. The complexities of street-view

Wang Li is with the State Key Laboratory of Remote Sensing Science, Aerospace Information Research Institute, Chinese Academy of Sciences, Beijing 100094, China (e-mail: lwwhdz@sina.com).

Yanjie Lv, Shuai Gao and Yuchu Qin are with International Research Center of Big Data for Sustainable Development Goals, Beijing 100094, China(e-mail: lvyj@aircas.ac.cn; gaoshuai@aircas.ac.cn; <a href="mailto:quotafata-quota

introduce difficulties in understanding urban scenes for object detection, semantic information extraction, and incorporating the features to restore occluded regions effectively as well. Fundamentally, understanding the global context through the undamaged regions and generating fine local details that align with the global scenes are the most crucial prerequisites for image inpainting. Existing networks adopted strategies, to perform image inpainting, encoder-decoder e.g., architectures[10, 15], dilated convolutions[16], convolutions[17], Fourier convolutions[3], and stylized transformer blocks[18], which simultaneously expand the receptive field and capture long-range dependencies. Furthermore, multi-stage approaches[19] utilize structural information, such as edges or labor-intensive semantic maps, to enhance image content reasoning. However, these approaches cannot effectively capture multi-level semantics in the unmasked region and propagate the image semanteme to the masked areas in complex urban scenes. As shown in Fig. 1(ce), the incoherent local details would be generated with the existing models, potentially resulting in the presence of visual artifacts in street-view images.

Simultaneously, generating pairs of image, comprising an input image and a corresponding binary mask, is also a key step in model training for image inpainting algorithms. The objective of image inpainting models is to remove the moving objects by filling the areas with textures and structures of the background, while the new moving objects should not be hallucinated inside the images. Many existing inpainting approaches[20] rely on randomly selecting images without filtering scenes containing traffic crowds and generating masks by randomly locating rectangles or providing the area of moving objects directly. However, training models with such sample images would induce undesirable color bleeding along object boundaries, and also introduce the synthesis of object-like artifacts within the inpainted regions[21].

In this paper, we present a Multi-Scale Prior Feature Guided Image Inpainting Network (MFN) model, a novel Deep Neural Network that effectively restore the coherent structure and intricate details of static urban scenes, following the removal of moving objects as shown in Fig. 1(f). The network is designed with a semantic prior prompter with Semantic Pyramid Aggregation (SPA) modules and a semantic enhanced image generator with Learnable Prior Transferring (LPT) modules, contextual attention mechanism is also applied in the model. A background-aware data processing scheme was adopted to prevents the generator from synthesizing new objects inside holes and meets the removal application in street-view images.

In summary, our contributions are summarized as follows:

1.We propose MFN, a novel dual Encoder-Decoder architecture for street-view image inpainting, which formed by a semantic prior prompter with SPA blocks and a semantic enhanced image generator with LPT blocks and a contextual attention mechanism.

2. A background-aware data processing pipeline prevents the generator from synthesizing new objects inside holes and meets the removal application in street-view images.




Fig. 1. Static urban scene image restoration of different methods. (a) and (b) are input image and mask. (c)Conventional techniques for street-view image (e.g., EC[1]) often rely on structural information such as object contours in multi-stage modules that generate unreliable results and boundaries. (d) and (e) are the inpainted results of the current high-resolution image inpainting method(e.g., AOT [2], LaMa [3]), which cannot retain original structural details. (f) Our method adopts rich knowledge from the pretrain model to obtain reasonable structure details to generate excellent results over the whole image.

3. Extensive experiments on the benchmark dataset demonstrate the superiority of our MFN in recovering visually realistic street-view images.

The remaining of this paper is organized as follows: Section 2 presents related works to the proposed approach. The proposed network is presented and described in Section 3. Section 4 gives the whole experimental details, results and discussion, including qualitative, quantitative and visual quality comparisons, and ablation experiments are introduced in this part. Finally, Section 5 contains the conclusions.

II.RELATED WORK

Recently, several image inpainting strategies have been proposed to improve visual characteristics in images. These methods can be classified into two categories: rule-based methods and data-driven methods.

A. Rule-based Methods

Generally, rule-based image inpainting algorithms could be broadly categorized into two groups: diffusion-based[9, 22] and patch-based[23, 24]. Diffusion-based methods aim to iteratively propagate visual content from neighboring known areas to the damaged regions, guided by specific partial differential equations. Patch-based methods assume that missing regions can be filled with appropriate candidate patches from undamaged regions or external databases. While traditional image inpainting methods have shown promising results for images with plain backgrounds or repeated textures, they face challenges in generating realistic content for complex scenes. This challenge primarily arises from their constrained semantic comprehension when confronted with areas of absence.

B. Data-Driven Methods

In recent years, significant progress has been made by the emergence of Convolutional Neural Networks (CNNs)[25] and Generative Adversarial Networks (GANs)[26] for image inpainting. In contrast to traditional image inpainting methods, learning-based approaches can learn high-level features and image distributions that align with human visual perception through data-driven approaches. These approaches have been

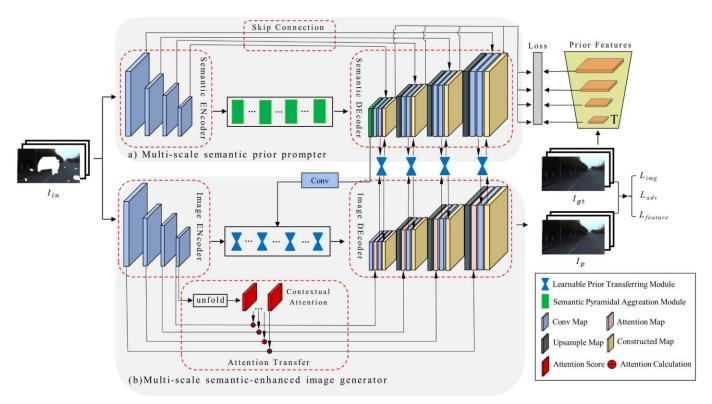


Fig. 2. Architecture of the proposed MFN: it is designed upon a dual Encoder-Decoder architecture, consisting of a multi-scale semantic prior prompter and a multi-scale semantic-enhanced image generator. The prompter learns multi-scale rich and discriminative representations under the supervision of pre-train model. The generator with LPT, a carefully designed module to adaptively fuse the semantic prior features and exchange information in decoder to restore reasonable structure and texture. The whole network is trained in an end-to-end manner.

shown to improve the poor performance of traditional methods on real-world data in various scenarios. Pathak et al.[10] introduced an encoder-decoder architecture to perform global image context encoding and feature decoding. Subsequently, various U-Net based[27] and other notable networks have been proposed for image inpainting, aiming to reduce visual artifacts and generate high-quality images. Iizuka et al.[28] proposed global and local discriminators based on fully convolutional networks (FCN) to enhance the consistency of global and local content. Yu et al.[29] incorporated a context attention mechanism to find similarities for enhancing the restoration of high-frequency information. Following that, techniques such as partial convolution [13], gated convolution[17], and region normalization[29] were developed to improve the distinction between valid pixels and damaged regions during feature extraction. Furthermore, Suvorov et al.[3] introduced the Fast Fourier Convolution into image inpainting to achieve a larger effective receptive field for understanding the global structure of an image. Li et al.[18] developed a stylized transformer block for generating diverse image contexts. Despite the adoption of diverse network architectures and learning techniques, these methods encounter challenges in maintaining satisfactory structural consistency in complex scenes.

C. Visual prior-guided methods

With the continuous pursuit of image repair quality, the proportion of the visual prior-guided is gradually increasing, where a two-stage network[1] leveraged edge information as prior knowledge to enhance the consistency of an image's structure. Other approaches[30] also used edge-preserving

images or semantic maps as extra supervision to achieve better performance in structure inpainting. Subsequently, the use of visual priors to guide the inpainting process has emerged as an active research area, with the goal of restoring structural information in images. Song et al.[20] employed semantic maps to guide the restoration of damaged images. However, the experiments only utilized small, rectangular-shaped masks, resulting color-bleeding effect in the boundary. Pinto et al.[19] introduced a multi-stage network that utilizes semantic maps and edges as prior information to enhance the structural consistency of image restoration. Similarly, Cao et al.[31] achieved successful restoration of structural details in indoor urban scenes (e.g., edges and lines) by mapping them into a specific tensor space. However, these methods with such successive procedures have limitations due to the fact that the restored image quality is highly dependent on the filled semantic map and edges, poorly filled prior will tremendously influence the restored images through error accumulation. Moreover, these methods require labor-intensive manual annotation for creating semantic maps, which can be challenging and time-consuming. In comparison, our method employs prior features learned at multiple scales from pretrained models [32] to improve global context understanding. This approach provides more discriminative supervision during the inpainting process and reduces the need for heavy annotation in specific datasets. In addition, By adopting a single-stage and multi-scale feature fusion strategy in image method effectively restoration, our mitigates accumulation and enhances the overall structural texture. particularly in high-resolution urban street-view images.

III. METHODOLOGY

The deep generative model for street-view image inpainting is divided into parallel branches: multi-scale semantic prior prompter and multi-scale semantic-enhanced image generator, as illustrated in Figure 2. Both branches employ the Encoder-Decoder architecture for generation, along with the Soft-Mask Patch GAN[2] as a discriminator. In this section, we first present the multi-scale semantic prior prompter and supervision signals. Second, we provide a detailed description of multi-scale semantic-enhanced image generator. Next, we represent our experiment dataset and background-aware data processing. Finally, we elucidate the experimental training and testing strategy.

A. Multi scale semantic prior prompter

According to Fig. 2(a), I_{gt} indicates the ground truth, which is only involved in the training stage. Meanwhile, I_{in} represents the damaged image, comprising the binary mask M_{in} and I_{gt} . The workflow involves several key steps: initially, the input image I_{in} and mask M_{in} are fed into the semantic encoder, denoted as E_s , which extracts rich low-level features at different scales from the original input and generates a conditional input. Subsequently, we incorporate eight SPA modules, strategically enhancing the correlation between image content and semantic features. Finally, during the feature decoding stage, we exploit up-sampling layers to generate multi scale semantic priors with multi-scale skip connections. Simultaneously, we employ an image classification pre-trained model[32], denoted as T, to provide feature maps S_i^{dist} as the supervision for learning the semantic priors. We aim to extract more discriminative representations of specific objects in complex street-view image, allowing the common knowledge to be transferred to the prior prompter. To concisely describe this process, we formulate (1-4) that capture the interplay of these components. All the size of feature map in our MFN could be represented as (5).

$$S_t^{enco} = E_s(I_{gt} * (1 - M_{in})) \tag{1}$$

$$S_I^{Deco} = \text{Conv}(\text{Multi_SPA_Modules}(S_I^{enco}))$$
 (2)

$$S_{t}^{Deco} = \operatorname{Conv}(U(S_{t+1}^{Deco}), S_{t}^{Enco})$$
 (3)

$$S_{I}^{dist} = T_{c}(I_{ot}) \tag{4}$$

$$\frac{h}{2^{l-1}} \times \frac{w}{2^{l-1}}, l \in \{1, 2, 3, 4\}, L = 4$$
 (5)

Where U donates the Up-sampling layer. The SPA and the loss function of prior promoter are described in detail next.

1)Semantic Pyramidal Aggregation Module: In the intricate milieu of complex street-view images, where objects vary in both scale and viewing angles, enhancing the network's semantic comprehension becomes imperative. This can be achieved by effectively capturing intricate relational patterns to facilitate contextual understanding. The structure of the SPA block is illustrated in Fig. 3. While dilated convolution[35] known for utilizing diverse sizes of dilated convolution kernels, enables the acquisition of global and local feature patterns. We

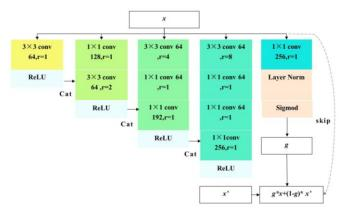


Fig. 3. An illustration of Our proposed *Semantic Pyramidal Aggregation* (SPA) Res Blocks. Cat(·) means the channel-wise concatenation.

have motivated to divide the standard convolution kernel into four sub-kernels on the channel and then overlay the feature maps obtained from smaller dilated convolution kernels layer-by-layer on each channel. This process enhances the reliability of global and local information, empowering the semantic prior prompter to capture a broad range of visual feature patterns and promote contextual content reasoning.

In addition, the identical residual connections[33] can effectively alleviate gradient vanishing in deep networks, but they overlook the discrepancies in pixel values between the inside and outside regions of missing areas, leading to color disparity in the synthesized area. To address this issue, we employ gated residual connections [2], which further update the features inside the region while preserving the features outside the region. The gated residual connection employs a standard convolution operation on the input feature x followed by a sigmoid function to calculate the gated value y. Subsequently, the SPA block performs a weighted sum using y to aggregate the input feature y and the learned residual feature y.

$$x_{out} = x \times g + x \times (1-g) \tag{6}$$

2) Prior Loss: Apart from the network architecture, another important focus is the efficient loss function. As we all know, the training process of prior promoter has certain guiding significance for image generator and can improve the stability of network. Therefore, we adopt the L_I reconstruction loss[34] to supervise the semantic prior learner in learning specific prior features for filling missing regions:

$$L_{prior} = \sum_{l} \left\| \left(S_{l}^{dist} - f(S_{l}^{Deco}) \odot (1 + \alpha M_{l}) \right) \right\| \tag{7}$$

The semantic prior loss incorporates the Hadamard product \odot to calculate the error between the channel-mapped encoded features f() and the resized mask M_{I} , which has the same size as S_{I}^{dist} . Additionally, α represents an additional constraint for the masked region.

B. Multi scale semantic-enhanced image generator

As shown in Fig. 2(b), we employ the same encoding strategy as mentioned in the semantic prior prompter to extract low-level visual representations from the damaged image I_{in} and its

binary mask M_{in} , but they do not share any parameters. Then we apply eight LPT modules to the last features F_l^{enco} in image encoder to derive the F_L^{Deco} , aiming to adaptively incorporate the semantic priors S_L^{Deco} into image encoding features. In addition, we adopt the attention transfer mechanism with all image encoding features to preserve the image details. During each level of image decoding stage, the attention map will be injected into image decoding feature F_L^{Deco} to derive F_l^u . Then, the prior feature, S_l^{Deco} , and the up-sampled image feature F_{l+1}^u of each decoding layer, are directed sent into LPT block for information exchange and adaptively fusion. In summary, we get the final results I_p by (8-13).

$$F_I^{enco} = E_I (I_{gt} * (1 - M_{in}))$$
 (8)

$$F_{l}^{Attn} = AttentionTransfer(F_{l}^{Enco})$$
 (9)

$$F_L^{Deco} = \text{Multi_LPT_Modules}(F_L^{enco}, \text{Conv}(S_L^{Deco}))$$
 (10)

$$F_{l}^{u} = \operatorname{Conv}(F_{l}^{Attn}, F_{l}^{Deco})$$
 (11)

$$F_l^{Deco} = LPT(U(F_{l+1}^u), S_l^{Deco})$$
(12)

$$I_{p} = \operatorname{Conv}(F_{I}^{Deco}) \tag{13}$$

where F_l^{Atm} denotes the attention map. The LPT module, attention transfer mechanism and the final loss function of the image generator are described in detail next.

1) Learnable Prior Transferring Module: The reason for the LPT is that the image encoding feature and prior features, learned from the pre-trained model, exist in different domain spaces and feature levels. Concatenating or adding these features for straightforward fusion hampers the learning process. Therefore, there is a need to effectively combine these two branches of features into unified representations. The LPT block can adaptively incorporate learned prior features with the generated image features, as shown in Fig. 4. The LPT block serves two purposes: firstly, it facilitates the adaptive incorporation of multiscale semantic prior features and image features to generate coherent structures and clear textures. Secondly, it effectively exchanges semantic-image information in each layer of decoders to reduce error accumulation. To transfer the prior features into the image generator, the LPT block first normalizes the input image feature, F_i using region normalization (RN). Subsequently, using SPADE, two sets of different affine transformation parameters, denoted as $[\beta, \gamma]$, and are learned from S_{l}^{Deco} to conduct spatial pixel affine transformations on the image features F_l , as shown in (13) and (14).

$$[\beta, \gamma] = SPADE(S_{i}^{Deco}) \tag{13}$$

$$F_{i} = \beta \mathbb{E} \operatorname{RN}(F_{i}^{u}) + \gamma \tag{14}$$

2)Attention Transferring: The rich low-level features play a crucial role in generating vivid textures and fine details during the inpainting process, such as texture and color. Hence, it is straightforward to incorporate a multi-level attention transfer mechanism that leverages images at the high-level features as a reference to capture low-level features and feed them into the decoder. Inspired by [35], we further adopt shared attention

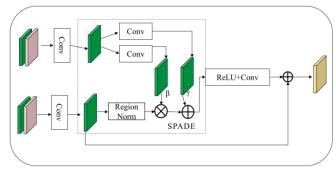


Fig. 4. Structures of our LPT Module and the Multi LPT Modules. The LPT consists one SPADE module to adaptively incorporate prior feature with image feature in image decoding-stage.

scores to reduce computational cost. Given a patch f_i of fixed size learned from feature map F_i^{enco} , we first calculate its cosine similarity with another patch f_j . Then, we compute the attention scores $F_{i,j}^{soft}$ for f_j w.r.t f_i using a softmax function. Finally, we use the attention scores calculated by the last layer in the image encoder and then apply the attention scores back to the shallow layers to compute the attention maps. The whole process could be formulated by (15-17), where N=32*32=1024.

$$F_{ij} = \left\langle \frac{f_i}{\|f_i\|_2}, \frac{f_j}{\|f_j\|_2} \right\rangle \tag{15}$$

$$F_{i,j}^{soft} = \frac{\exp(F_{ij})}{\sum_{i=1}^{N} \exp(F_{ij})}$$
(16)

$$F_{Atm}^{l} = \sum_{i=1}^{N} F^{l} \bullet F_{i,j}^{soft}$$
 (17)

3)Final Loss Function: The principle of choosing optimization objectives in image inpainting aims to generate accurate pixel-level reconstruction and high visual fidelity of the synthesized images. To this end, we employ several optimization objectives, including the L_{I} loss, style loss[36] L_{style} , perceptual loss[37] L_{perc} , adversarial loss[2] L_{adv} , and the prior loss L_{prior} mentioned earlier. Firstly, the L_{1} loss is utilized to ensure precise reconstruction at the pixel level.

$$L_{rec} = ((I_p - I_{gt}) \odot (1 + \alpha M)) \tag{18}$$

The effectiveness of incorporating perceptual loss and style loss in image restoration tasks[35] has been widely demonstrated. The perceptual loss reduces the L_t distance between the predicted and ground-truth value, enabling the network to preserve the structure and content of the original image.

$$L_{perc} = \sum_{i} \frac{\left\| \Phi_{i}(x) - \Phi_{i}(z) \right\|}{N_{i}}$$
(19)

where $\Phi_i(x)$ is the activation map from the *i*-th layers of a pre-trained network (e.g., VGG19[38]), N_i is the number of elements in $\Phi_i(x)$. The style loss measures the stylistic

TABLE I DATASET DETAILS

Name	Training	Image size for training	Testing	Image size for testing	Total
Apolloscapes	20266	512×512	1200	1024×512	21466
Cityscapes	21600	512×512	1200	1024×512	22800

differences between the generated image and the original image. It also reduces the L_1 distance between the Gram matrix of the generated feature and the true values, allowing the generated image to better retain the texture and color of the original image.

$$L_{style} = E \left[\left\| \Phi_{i}(x)^{T} \Phi_{i}(x) - \Phi_{i}(z)^{T} \Phi_{i}(z) \right\|_{1} \right]$$
 (20)

Finally, in order to reduce the blurring in results, we employ the adversarial loss in SM-Patch GAN[2] to improve the visual fidelity of synthesized images.

$$L_{adv}^{D} = E_{z \sim P_{z}} \left[D(z) - \sigma (1 - M)^{2} \right] + E_{x \sim P_{data}} \left[(D(x) - 1)^{2} \right]$$
(21)

$$L_{adv}^{G} = E_{z \sim P_{z}} \left[(D(z) - 1)^{2} \odot M \right]$$
 (22)

The full objective function of MFP can be written as:

$$L = L_{prior} + \lambda_{rec} L_{rec} + \lambda_{perc} L_{perc} + \lambda_{style} L_{style} + \lambda_{adv} L_{adv}^{D}$$
 (23)

where the form of L_{prior} is shown in (7). For our experiments, we empirically choose, $\alpha = 1$, $\lambda_{rec} = 1$, $\lambda_{perc} = 0.5$, $\lambda_{style} = 250$, $\lambda_{adv} = 0.01$ for training.

C. Dataset and background-aware data processing

Recent studies have demonstrated that the augmentation of valid training data significantly enhances the performance of deep neural networks[39]. Therefore, we aim to obtain more valuable data by customizing the dataset. The image inpainting generative network requires learning texture from many unoccluded street-view images. Since there are many noise and undesirable pictures in the collected street view pictures, we propose a background-aware data processing to perform the sample image selection and encourage the generator to fill occluded regions with contextually plausible backgrounds. The pipeline consists of an image filter and mask producer, as shown in Fig. 6. Firstly, to create the image filter, we utilize the object detection model[40] trained on the large dataset[41] to filter out the images where the ratio of moving objects' areas is less than 5%. Such a filtering mechanism redirects the focus of generator towards background contents. Secondly, how to generate synthetic masks used during inpainting training also deserved to be considered. Because this will greatly affect whether the generated content by the generator is consistent with the background [42]. Specifically, we first pass the training images to object detection model[40] to generate highly accurate object bounding box. Next, we randomly sample some instance-level segmentation annotations from the internal database to create a hole, which serves as the initial mask along with object hole. Finally, we compute the overlapping ratio between the hole and each object bounding box from an image. If the overlapping ratio is larger than a threshold, we exclude the bounding box of each instance from the hole. Otherwise, we

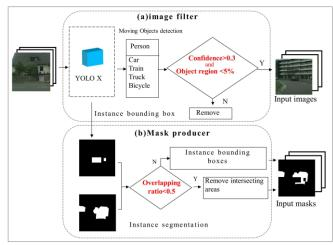


Fig. 6. An illustration of our proposed background-aware data processing pipeline. (a) The image filter with object detection model is purposed to filter out images with moving objects' area ratio is less than 5%. (b) The mask producer employs a filtering mechanism to generate object-aware masks that better simulate object removal cases.

choose the bounding box of each instance as the output mask. And we set the threshold to 0.5 in this paper.

We employ the Apolloscapes[43] dataset and Cityscapes[44] dataset for training and testing in our experiments. The Cityscapes dataset is a comprehensive and high-quality collection of urban street scenes designed for advancing research in computer vision and deep learning. It encompasses a vast array of high-resolution images captured from various cities, showcasing diverse lighting scenarios, and traffic situations. The Apolloscapes dataset is a remarkable compilation of real-world data specifically curated to support research and development in the field of autonomous driving and map services. Both are crucial resources for training and evaluating algorithms related to scene understanding, autonomous driving, and urban environment analysis. We feed the image dataset into our data processing pipeline to generate image pairs for training and testing. The dataset details are listed in Table I. To conduct a fair evaluation, the images were randomly cropped into a size of 512×512 during the training phase, and a size of 1024×512 during the testing phase.

D. Training and evaluation

The experiment is implemented with PyTorch under Ubuntu. When training network, we use the Adam with $\beta_1 = 0$ and $\beta_2 = 0.99$ as optimizer, the batch size is set to 8 and the maximum training iterations is 200K. The initial learning rate is set to $1 \times 10-4$ for all experiments, and we decay it $1 \times 10-4$ to $1 \times 10-5$ in the last 20K iterations. Besides, we also use the SM-Patch GAN[2] for adversarial training as in the previous work.

We conduct several comprehensive comparisons between our proposed method (MFN) and several state-of-the-art approaches that are specifically designed for high-resolution image inpainting. AOT [2] uses the transformer mechanism, which is successful in the field of deep learning in a single network. LaMa[3] use FFC to replace normal convolution, expanding receptive field in shallow network. MAT[18] design the mask-aware transformer block for large hole image inpainting. HINT[45] introduces the Mask-aware Pixel-shuffle Down-sampling Module (MPD) and Spatially-activated Channel Attention Layer to preserve visible information from corrupted images, especially in scenarios with extensive missing regions. To fairly assess the performance of these networks, we retrain the models using the provided code and evaluate them using the same image-mask pairs to verify the accuracy of the networks. In terms of evaluation indicators, we employ peak signal-to-noise ratio[18, 29] (PSNR), structural similarity[46] (SSIM), mean absolute error[27, 47] (MAE), root mean square error[47] (RMSE), and Learned Perceptual Image Patch Similarity(LPIPS) to assess the quality of the synthesized image.

To the best of our knowledge, there is currently no dataset available that offers a specific and precise collection of paired static and dynamic street-view images. As a result, assessing the quality of synthesized images after object removal using objective metrics becomes a challenge. Therefore, a subjective visual comparison survey is further conducted to measure the performance of our proposed method. We invited 30 experts in image processing to participate in the survey. The expert,

unaware of the specific inpainting method under evaluation, are tasked with selecting the most plausible image from our proposed approach and baseline methods. Each expert answers 40 randomly selected questions from either the Apolloscapes or Cityscapes dataset. We collect 1300 valid votes to ensure reliable statistical analysis, diligently recording participants' responses and summarizing the resulting statistical data.

IV. RESULT ANALYSIS

A. Object Removal Qualitative Comparison

The Object removal qualitative comparisons on the Apolloscapes dataset and Cityscapes dataset between the baseline methods and our method in Fig. 6 and Fig. 7. Compared to the baseline methods, the significant improvement of our method is the more reasonable and fine-grained texture. The multi-scale semantic prior features provide rational guidance for generating intricate scene targets and edges, thereby enabling superior detection of the structure and color of the missing areas. The input images from the Apolloscape dataset are shown in Fig. 6. These images showcase urban street views with varying lighting conditions, locations, and levels of occlusion caused by moving objects. The synthesized results of the AOT are displayed in Fig. 6(b). All results are failed to capture the reasonable structure and significantly affected by the shadow, resulting in distorted and visually hazy content in




Fig. 6. Comparisons with existing methods on Apolloscapes dataset. The area in red box is enlarged for better visualization.



Fig. 7. Comparisons with existing methods on Cityscapes dataset. The area in red box is enlarged for better visualization.

the hole. The restored results of LaMa and MAE are presented in Fig. 6(c) and Fig. 6(d). Although both can accurately reconstruct the overall texture and structure, they fail to capture fine details in the yellow regions, leading to partial artifacts. HINT has shown state of art performance on the Place and Cereb datasets, but the results obtained Apolloscape dataset, which contains more complex urban scene, still show serious distortions in structure, as shown in Fig. 6(e). In contrast, our method generates more reasonable global structures and more distinct image textures, such as a more natural road boundary and the shadow on the road. These can strongly validate that our method excels in synthesizing natural structures and textures that align with human imagination.

The Apolloscape dataset primarily consists of urban highways captured exclusively in Beijing with minimal variation in data distribution. In contrast, The Cityscapes dataset presents a myriad of complex and diverse scenes, characterized by significant variations in lighting conditions and a multitude of object label categories. Therefore, conducting the moving objects removal task on it poses a significantly greater challenge. In the first and third row of Fig 7, the overall images are dark and portray a densely populated urban street intersection. The restored results by AOT and MAT all present a small amount of mask traces and the textures seem blurry, while the result of LaMa fails to complete the structure of the door in the yellow regions. In the fifth and seventh rows

of Fig. 7, the light condition of the images is brighter and occluded regions are bigger than the upper images. The results of AOT, LaMa and HINT failed to generate building and road structures, filling in the holes with checkerboard artifacts. The MAT generates distorted building and road structures and blurry details. While our network accurately restores identification lines and road shoulders and well preserves finegrained textures.

B. Inpainting Quantitative Comparison

To conduct a more detailed comparison, the mask set are pregrouped into six intervals according to the size of the masks $(0\%-10\%, 10\%-20\%, \ldots, 50\%-60\%)$. As illustrated in Table III and Table IV, the results highlight the superiority of our proposed network in comparison to existing methods. Especially, even when confronted with challenging urban street view images containing a substantial proportion of missing areas (i.e., 40-60% mask), our network exhibits excellent reconstruction capability due to its global understanding of the image. In Cityscapes datasets, we can clearly observe the significant improvements achieved by our proposed network across all mask rates on all metrics. Our algorithm improves the PSNR and SSIM by 3.08% and 0.90%, respectively, and meanwhile reduces the MAE, RMSE, and LPIPS by 16.72%, 7.83%, and 19.24%, respectively, compared to the LaMa at large hole-to-image 60% mask. Compared to HINT, we also improved MAE and LPIPS by nearly 9.5% and 41.07% on

TABLE III

QUANTITATIVE COMPARISON BETWEEN THE BASELINE METHODS AND OUR METHOD ON APOLLOSCAPE DATASET (\downarrow LOWER IS BETTER. \uparrow HIGHER IS BETTER. BEST RESULTS ARE HIGHLIGHTED).

Mask Ratio	Model	PSNR	SSIM	MAE	RMSE	LPIPS
	AOT ²⁰²¹	35.35	0.9653	0.0069	5.70	0.0309
	MAT^{2022}	35.60	0.9713	0.0063	4.88	0.0286
10%	LaMa ²⁰²³	35.70	0.9723	0.0048	4.85	0.0244
	HINT ²⁰²⁴	35.49	0.9725	0.0049	5.00	0.0250
	OURS	35.82	0.9728	0.0055	4.84	0.0243
	AOT^{2021}	30.43	0.9117	0.0132	9.62	0.0690
	MAT^{2022}	30.71	0.9275	0.0126	8.94	0.0623
20%	$LaMa^{2023}$	30.81	0.9280	0.0112	8.22	0.0556
	HINT ²⁰²⁴	30.64	0.9283	0.0110	8.19	0.0949
	OURS	30.84	0.9297	0.0108	8.15	0.0554
	AOT ²⁰²¹	27.21	0.8791	0.0185	13.51	0.1025
	MAT^{2022}	27.62	0.8835	0.0174	11.89	0.0941
30%	$LaMa^{2023}$	27.68	0.8859	0.0163	11.54	0.0864
	HINT ²⁰²⁴	27.65	0.8860	0.0164	11.57	0.0877
	OURS	27.76	0.8870	0.0147	11.32	0.0850
	AOT ²⁰²¹	26.73	0.8477	0.0226	13.81	0.1267
	MAT^{2022}	27.11	0.8542	0.0214	12.28	0.1145
40%	$LaMa^{2023}$	27.25	0.8515	0.0218	11.97	0.1061
	HINT ²⁰²⁴	27.28	0.8546	0.0220	11.45	0.1161
	OURS	27.41	0.8553	0.0182	11.78	0.1040
	AOT ²⁰²¹	25.39	0.8131	0.0297	16.61	0.1491
	MAT^{2022}	25.74	0.8154	0.0274	14.90	0.1377
50%	$LaMa^{2023}$	25.77	0.8178	0.0276	14.42	0.1307
	HINT ²⁰²⁴	25.53	0.8128	0.0243	14.48	0.1389
	OURS	25.80	0.8227	0.0237	14.28	0.1257
	AOT ²⁰²¹	24.80	0.7784	0.0370	16.69	0.1673
	MAT^{2022}	25.19	0.7828	0.0342	15.06	0.1545
60%	LaMa ²⁰²³	25.24	0.7878	0.0359	14.98	0.1475
	HINT ²⁰²⁴	25.34	0.7831	0.0326	15.19	0.1453
	OURS	25.51	0.7910	0.0293	14.62	0.1432
	AOT^{2021}	28.32	0.8659	0.0213	12.66	0.1076
	MAT ²⁰²²	28.66	0.8725	0.0199	11.33	0.0986
Average	LaMa ²⁰²³	28.74	0.8739	0.0196	11.00	0.0918
٥	HINT ²⁰²⁴	28.65	0.8729	0.0185	10.98	0.1013
	OURS	28.86	0.8764	0.0170	10.83	0.0896

average. In Apolloscape dataset, despite the relatively fixed city highway structure, the proposed method still improves the MAE, RMSE and LPIPS by 16.71%, 2.46% and 3.0%, respectively, compared to LaMa with the 60% mask. Overall, MFN increase the PSNR and SSIM by about 0.40-1.90% and 0.28%-1.22%, and decreases the MAE, RMSE and LPIPS by 8.07%-20.10%, 1.35%-14.41% and 2.37%-16.71% on Apolloscape dataset. While on Cityscapes dataset, MFN achieves better performance, which increase the PSNR and SSIM by about 0.24-4.33% and 0.46%-1.24%, and decreases

the MAE, RMSE and LPIPS by 9.55%-19.71%, 0.19%-16.89% and 16.69%-41.79%.

C. User Study

The results of visual comparison survey suggest that the proposed MFN significantly improves the reliability and validity of street view, as shown in Table V. Results show that our method receives most votes on realistic object removal requests, with all support rates exceeding 70%. And it's worth noting that in comparison with the results of the MAT algorithm, the MFN algorithm obtained a high support rate of 81.86%. The

TABLE IV QUANTITATIVE COMPARISON BETWEEN THE BASELINE METHODS AND OUR METHOD ON CITYSCAPES DATASET (\downarrow LOWER IS BETTER. \uparrow HIGHER IS BETTER. BEST RESULTS ARE HIGHLIGHTED).

Mask Ratio	Model	PSNR	SSIM	MAE	RMSE	LPIPS
	AOT ²⁰²¹	32.40	0.9593	0.0063	7.89	0.0369
	MAT^{2022}	32.50	0.9641	0.0069	7.17	0.0368
10%	$LaMa^{2023}$	32.57	0.9653	0.0058	7.06	0.0336
	$HINT^{2024}$	32.65	0.9632	0.0038	5.42	0.0516
	OURS	32.77	0.9679	0.0055	6.75	0.0302
	AOT ²⁰²¹	27.04	0.9149	0.0132	13.02	0.0766
	MAT^{2022}	27.74	0.9207	0.0126	11.69	0.0730
20%	$LaMa^{2023}$	28.04	0.9214	0.0112	11.25	0.0740
	$HINT^{2024}$	28.34	0.9217	0.0099	9.99	0.1082
	OURS	28.46	0.9264	0.0108	10.84	0.0608
	AOT ²⁰²¹	26.03	0.8785	0.0185	15.93	0.1103
	MAT^{2022}	26.42	0.8820	0.0174	14.34	0.1094
30%	$LaMa^{2023}$	26.79	0.8868	0.0163	13.99	0.1069
	HINT ²⁰²⁴	26.67	0.8841	0.0163	13.62	0.1570
	OURS	27.13	0.8895	0.0147	12.93	0.0873
	AOT ²⁰²¹	24.44	0.8488	0.0226	17.86	0.1380
	MAT^{2022}	24.83	0.8488	0.0218	17.30	0.1356
40%	$LaMa^{2023}$	25.00	0.8513	0.0214	16.21	0.1276
	HINT ²⁰²⁴	25.62	0.8538	0.0193	14.29	0.1903
	OURS	25.68	0.8552	0.0182	15.00	0.1057
	AOT ²⁰²¹	22.34	0.8024	0.0297	21.47	0.1684
	MAT^{2022}	22.93	0.8085	0.0276	19.95	0.1659
50%	$LaMa^{2023}$	23.13	0.8096	0.0274	19.32	0.1560
	HINT ²⁰²⁴	23.43	0.8091	0.0257	18.56	0.2234
	OURS	23.85	0.8144	0.0237	17.86	0.1299
	AOT ²⁰²¹	21.95	0.7658	0.037	24.37	0.2002
	MAT^{2022}	22.11	0.7769	0.0359	23.47	0.1983
60%	$LaMa^{2023}$	22.29	0.7734	0.0342	21.75	0.1822
	$HINT^{2024}$	22.78	0.7776	0.038	21.83	0.2431
	OURS	23.00	0.7805	0.0293	20.17	0.1528
	AOT ²⁰²¹	25.70	0.8616	0.0212	16.76	0.1217
	MAT^{2022}	26.09	0.8668	0.0204	15.65	0.1198
Average	$LaMa^{2023}$	26.30	0.8680	0.0194	14.93	0.1134
-	$HINT^{2024}$	26.75	0.8683	0.0188	13.95	0.1623
	OURS	26.82	0.8723	0.0170	13.93	0.0945

subjective assessment by domain experts, who were unbiased regarding the specific method employed, reinforces the conclusion that our method shows more advantages and efficiency.

D. Ablation Studies

In this section, we aim to investigate the contributions of different components within our framework to the overall performance and assess the impact of using different supervised models on the generated results. All models are trained as well as tested using the same settings for fair comparisons. The above research is conducted on the Cityscapes dataset.

1) The influence of each module of the network: We conduct quantitative comparisons, as shown in Table VI, to examine the influence of each module of the network. Firstly, we show the contributions of the semantic supervision by removing it from the network and directly concatenating the learned semantic priors and the image features in decoding stage, showing the substantial performance degradation. From the comparative

TABLE V
USER STUDY FOR PAIR-WISE COMPARISONS WITH AOT, MAT, AND LAMA ON APOLLOSCAPES AND CITYSCAPES. ">" MEANS OUR RESULT IS BETTER THAN THE OTHER. "<" MEANS OUR RESULT IS WORSE THAN THE OTHER. "=" MEANS OUR RESULT IS EQUAL TO THE OTHER.

Dataset	Apolloscapes			Cityscapes			
Votes	>	<	=	>	<	=	
Ours vs AOT	80.39 %	8.82 %	10.78 %	85.24 %	6.19 %	8.57 %	
Ours vs MAT	81.86 %	11.50 %	6.64 %	82.95 %	11.06 %	5.99 %	
Ours vs LaMa	70.91 %	12.27 %	16.82 %	75.34 %	12.56 %	12.11 %	

TABLE VI

TABLE 4. COMPARISONS ON THE CITYSCAPES DATASET OF (A) FULL MODEL (B) WITHOUT SEMANTIC SUPERVISION (C) WITHOUT LPT MODULE IN IMAGE GENERATOR. (D) WITHOUT MULTI-SCALE STRUCTURE IN PRIOR PROMPTER. (E) WITHOUT ATTENTION TRANSFER (F)WITHOUT SPA MODULE IN PRIOR PROMPTER.

Type	Model	PSNR	SSIM	MAE	RMSE	LPIPS
A	Full Model	26.81	0.8723	0.0170	13.92	0.0945
В	- W/O Semantic Supervision	25.98 ↓ ₀.83	$0.8611 \downarrow 0.0112$	0.0250 ↑ 0.0080	15.56 ↑ 1.64	0.1233 1 0.0288
C	- W/O LPT Block	26.06 ↓ ₀,75	0.8636 ↓ ₀.₀₀ѕ७	0.0239 ↑ 0.0069	15.02 1 1.10	0.1217 ↑ 0.0272
D	- W/O Multi-scale Structure	26.21 ↓ ₀.60	0.8690 ↓ ₀,₀₀₃₃	0.0224 ↑ 0.0054	14.62 ↑ 0.70	0.1147 ↑ 0.0202
E	- W/O Attention Transfer	26.34 ↓ ₀.47	0.8702 ↓ ₀.₀₀₂₁	0.0193 ↑ 0.0031	14.38 1 0.46	0.1077 ↑ 0.0132
F	- W/O SPA Block	26.66 ↓ 015	0.8706 ↓ 00017	0.0182 1 0.0042	14.12 ↑ 020	0.1023 ↑ 0.0078

results shown in rows A and B, we could conclude that the reduced model could not effectively capture helpful semantic information for global context understanding. Additionally, to evaluate the effects of the LPT module, we directly concatenate the prior features and image features, and then the results in row C demonstrate that the LPT module could adaptively fuse multi-scale semantic priors and low-level features. Besides, we show the effectiveness of leveraging multi-scale features in the prompter by only integrating with the smallest spatial size (64 \times 64) prior into the image generator. As shown in row D, we observe a significant decline in performance which demonstrates the importance of the incorporation of multi-scale features in image inpainting. Furthermore, we replace the attention transfer by skip connection and obtain the result in row E. The obvious performance decline proves that attention map in image inpainting facilitates the preservation of coherence and fine details in the inpainted regions. Finally, we removed the SPA module from the semantic prior prompter, leading to the results shown in row F. The performance decline further emphasizes the significance of enriched visual feature patterns in facilitating contextual content reasoning.

2)The different supervision: Considering that other types of priors, such as semantic maps and edge maps, have been employed in existing street-view image inpainting methods, and we explore alternative supervisions for learning prior features and determine whether they could enhance global understanding. We analyze the structural information generated by the EC[1] (Edge Completion) model, as illustrated in Figure 8(a). We observe that the synthesized edges failed to restore reasonable structures from the local to the global region, resulting in significant artifacts in synthesized urban street-view images. Subsequently, we visualize the multi-level learned priors under different semantic supervision, including object classification model TResNet[32] trained on the Open Image dataset[48], a target detection model YoloV7[49] trained on the

COCO[41] dataset and a semantic segmentation model HRNet[50] trained on the ADE20K[51] dataset. By clustering the prior features learned at different scales using the ISODATA algorithm, we obtained the results shown in Figure 8(b). The result indicates that the semantic prior prompter performed better under the supervision of the object classification model. Because the object classification model provides valuable information on global semantic understanding. Semantic information involves the objects in the image, their attributes, spatial relationships, and the overall




Fig. 8. Comparisons of the learned prior features. In (a), the figure shows the synthesized edge map and image in EC. In (b), the figure shows the multiscale prior features extracted from our MPF. The results of each row are supervised by different pretext models, which are listed as follows: TResNet for a classification task trained on the Open Image dataset, YoloV7 for object detection trained on the COCO dataset, and HRNet for semantic segmentation trained on the ADE20K dataset.

structure of the scene. While the object detection model focuses more on foreground targets, resulting in features that emphasize their location. And the semantic segmentation model primarily emphasizes the boundary of the target objects rather than the semantic understanding of complex scenes.

According to the above experimental results, our algorithm achieves the highest evaluation index and ensures the stability of network repair results in a large number of experiments, in terms of the quantitative, qualitative evaluation and visual comparison survey. With the guidance of semantic priors and attention map injected, we improve performance of our MPF model in comprehending global content, reasoning missing structural information, and generating visually realistic synthesized results.

V. CONCLUSION

In this paper, we propose a specifically designed framework named MFN which could generate street-view images without any moving objects. To achieve global context understanding of an image, a semantic prior prompter is proposed with SPA blocks to learn multi-scale and discriminative representations from the pretext model. In addition, a multi-scale semanticenhanced image generator with LPT blocks is designed not only for adaptively fusing the semantic prior features with low-level image features, but also for effectively exchanging semanticimage information in each layer of decoders. Finally, a background-aware data processing pipeline is developed to prevent the generator from synthesizing new objects inside the hole and reduce color-bleeding effects across the boundaries, meeting the object removal in real-world use cases. We conduct experiments on different resolutions and types of data to verify the effectiveness of the proposed model. In the experimental results of Apolloscapes dataset and the Cityscapes dataset, our algorithm shows improvements of approximately 1.9%, 0.4% in PSNR, 13.09%,12.12% in MAE and 2.37%, 16.89% in LPIPS, respectively compared to the baseline approaches. Simultaneously, a succession of supplementary ablation experiments has been conducted to affirm the efficacy of our proposed Multi-Feature Network (MFN). In conclusion, our method undeniably presents a compelling resolution, not solely for safeguarding privacy, but also for cultivating more dependable datasets tailored to urban applications involving street view imagery. Future work includes integrating our algorithm into advanced architectures and leveraging additional datasets to enhance its robustness and contribute to the advancement of the research area. These efforts hold the potential to be of great value to the broader scientific community.

ACKNOWLEDGMENT

The authors would like to thank the authors of the AOT, MAT, and LaMa for their efforts in sharing the code. They would also like to thank Huang X et al. and Cordts M et al. for providing the Apollopscapes dataset and Cityscapes dataset used in this study.

REFERENCES

- [1] K. Nazeri, E. Ng, T. Joseph, F. Z. Qureshi, and M. Ebrahimi, "EdgeConnect: Generative image inpainting with adversarial edge learning," in *IEEE/ CVF International Conference on Computer Vision Workshop*, Seoul, Korea (South), October, 27-28, 2019 2019, Seoul, Korea (South): IEEE, 2019, pp. 10-12, doi: 10.1109/ICCVW.2019.00408. [Online]. Available: https://arxiv.org/abs/1901.00212.pdf
- [2] Y. H. Zeng, J. L. Fu, H. Y. Chao, and B. N. Guo, "Aggregated contextual transformations for high-resolution image inpainting," *IEEE Trans. Visual Comput. Graphics*, vol. 29, no. 7, pp. 3266-3280, 2023, doi: 10.1109/TVCG.2022.3156949.
- [3] R. Suvorov et al., "Resolution-robust large mask inpainting with Fourier convolutions," in *IEEE/CVF Winter Conference on Applications of Computer Vision (WACV)*, January 3-8, 2022 2022, Waikoloa, HI, USA: IEEE, 2022, pp. 3172-3182, doi: 10.1109/WACV51458.2022.00323.
- [4] E. Marti, M. A. De Miguel, F. Garcia, and J. Perez, "A review of sensor technologies for perception in automated driving," *IEEE Intell. Transp. Syst. Mag.*, vol. 11, no. 4, pp. 94-108, 2019, doi: https://doi.org/10.1109/MITS.2019.2907630.
- [5] Z. J. Wang, Y. Wu, and Q. Q. Niu, "Multi-sensor fusion in automated driving: A survey," *IEEE Access*, vol. 8, pp. 2847-2868, 2019, doi: https://doi.org/10.1109/ACCESS.2019.2962554.
- [6] R. Cao et al., "Integrating aerial and street view images for urban land use classification," Remote Sens., vol. 10, no. 10, p. 1553, 2018, doi: https://doi.org/10.3390/rs10101553.
- [7] L. Cheng et al., "Crowd-sourced pictures geo-localization method based on street view images and 3D reconstruction," ISPRS J. Photogramm. Remote Sens., vol. 141, pp. 72-85, 2018, doi: https://doi.org/10.1016/j.isprsjprs.2018.04.006.
- [8] O. Elharrouss, N. Almaadeed, S. Al-Maadeed, and Y. Akbari, "Image inpainting: A review," *Neural Processing Letters*, vol. 51, no. 2, pp. 2007-2028, 2020, doi: 10.1007/s11063-019-10163-0.
- [9] M. Bertalmio, G. Sapiro, V. Caselles, and C. Ballester, "Image inpainting," in *Proceedings of the 27th annual conference on Computer* graphics and interactive techniques, 2000: New York:ACM, 2000, pp. 417-424, doi: 10.1145/344779.344972.
- [10] D. Pathak, P. Krähenbühl, J. Donahue, T. Darrell, and A. A. Efros, "Context encoders: Feature learning by inpainting," in *IEEE conference on Computer Vision and Pattern Recognition(CVPR)*, June 27-30, 2016 2016, Las Vegas, NV, USA: IEEE, 2016, pp. 2536-2544, doi: 10.1109/CVPR.2016.278.
- [11] J. H. Yu, Z. Lin, J. M. Yang, X. H. Shen, X. Lu, and T. S. Huang, "Generative image inpainting with contextual attention," in *IEEE/CVF Conference on Computer Vision and Pattern Recognition*, Salt Lake City, UT, USA, 2018, Salt Lake City, UT, USA: IEEE, 2018, pp. 5505-5514, doi: 10.1109/CVPR.2018.00577.
- [12] L. Liao, J. Xiao, Z. Wang, C.-W. Lin, and S. i. Satoh, "Guidance and evaluation: Semantic-aware image inpainting for mixed scenes," in *European Conference on Computer Vision*, August 23-28, 2020 2020, Glasgow, UK: Cham: Springer, 2022, pp. 683-700, doi: 10.1007/978-3-030-58583-9 41.
- [13] G. L. Liu, F. A. Reda, K. J. Shih, T.-C. Wang, A. Tao, and B. Catanzaro, "Image inpainting for irregular holes using partial convolutions," in Computer Vision - ECCV 2018: 15th European Conference, September 8-14 2018, Munich, Germany: New York: ACM, 2018, pp. 89-105, doi: 10.1007/978-3-030-01252-6_6.
- [14] K. He, X. Zhang, S. Ren, and J. Sun, "Deep residual learning for image recognition," in *Proceedings of the IEEE conference on computer vision* and pattern recognition, 2016, pp. 770-778.
- [15] S. Iizuka, E. Simo-Serra, and H. Ishikawa, "Globally and locally consistent image completion," ACM Trans. Graphics, vol. 36, no. 4, p. Article No. 107, 2017, doi: 10.1145/3072959.3073659.
- [16] F. Yu and V. Koltun, "Multi-scale context aggregation by dilated convolutions," arXiv preprint arXiv:1511.07122, 2015, doi: https://doi.org/10.48550/arXiv.1511.07122.
- [17] J. H. Yu, Z. Lin, J. M. Yang, X. H. Shen, X. Lu, and T. S. Huang, "Free-form image inpainting with gated convolution," in *IEEE/CVF International Conference on Computer Vision (ICCV)*, October 27 November 2 2019, Seoul, Korea (South): IEEE, 2020, pp. 4470-4479, doi: 10.1109/ICCV.2019.00457.
- [18] W. B. Li, Z. Lin, K. Zhou, L. Qi, Y. Wang, and J. Y. Jia, "MAT: mask-aware transformer for large hole image inpainting," in *IEEE/CVF Conference on Computer Vision and Pattern Recognition (CVPR)*, New

- Orleans, LA, USA, June 18-24, 2022 2022, New Orleans, LA, USA: IEEE, 2022, pp. 10748-10758, doi: 10.1109/CVPR52688.2022.01049.
- [19] F. Pinto, A. Romanoni, M. Matteucci, and P. H. Torr, "SECI-GAN: Semantic and Edge Completion for dynamic objects removal," in 25th International Conference on Pattern Recognition (ICPR), Milan, Italy, January 10-15, 2021 2020, Milan, Italy: IEEE, 2021, pp. 10441-10448, doi: 10.1109/ICPR48806.2021.9413320.
- [20] Y. Song, C. Yang, Y. Shen, P. Wang, Q. Huang, and C.-C. J. J. a. p. a. Kuo, "Spg-net: Segmentation prediction and guidance network for image inpainting," 2018.
- [21] H. T. Zheng et al., "Image Inpainting with Cascaded Modulation GAN and Object-Aware Training," in Computer Vision—ECCV 2022: 17th European Conference, Tel Aviv, Israel, October 23–27, 2022, Proceedings, Part XVI., 2022: Springer, pp. 277-296, doi: https://doi.org/10.48550/arXiv.2203.11947.
- [22] D. Ding, S. Ram, and J. Rodríguez, "Image inpainting using nonlocal texture matching and nonlinear filtering," *IEEE Trans. Image Process.*, vol. 28, no. 4, pp. 1705-1719, 2019, doi: 10.1109/TIP.2018.2880681.
- [23] C. Barnes, E. Shechtman, A. Finkelstein, and D. B. Goldman, "PatchMatch: A randomized correspondence algorithm for structural image editing," ACM Trans. Graphics, vol. 28, no. 3, p. Article No.24, 2009, doi: 10.1145/1531326.1531330.
- [24] Z. X. Liu and W. G. Wan, "Image inpainting algorithm based on KSVD and improved CDD," in *International Conference on Audio, Language and Image Processing (ICALIP)*, July 16-17, 2018 2018, Shanghai, China: IEEE, 2018, pp. 413-417, doi: 10.1109/ICALIP.2018.8455425.
- [25] A. Krizhevsky, I. Sutskever, and G. E. J. C. o. t. A. Hinton, "Imagenet classification with deep convolutional neural networks," vol. 60, no. 6, pp. 84-90, 2017.
- [26] I. Goodfellow et al., "Generative adversarial networks," Commun. ACM, vol. 63, no. 11, pp. 139-144, 2020, doi: 10.1145/3422622.
- [27] Y. H. Zeng, J. L. Fu, H. Y. Chao, and B. N. Guo, "Learning pyramid-context encoder network for high-quality image inpainting," in Proceedings of the IEEE/CVF Conference on Computer Vision and Pattern Recognition, 2019, pp. 1486-1494, doi: https://doi.org/10.48550/arXiv.1904.07475.
- [28] S. Iizuka, E. Simo-Serra, and H. J. A. T. o. G. Ishikawa, "Globally and locally consistent image completion," vol. 36, no. 4, pp. 1-14, 2017.
- [29] T. Yu et al., "Region normalization for image inpainting," Proceedings of the AAAI Conference on Artificial Intelligence, vol. 34, no. 7, pp. 12733-12740, 2020, doi: 10.1609/aaai.v34i07.6967.
- [30] H. Y. Liu, B. Jiang, Y. B. Song, W. Huang, and C. Yang, "Rethinking image inpainting via a mutual encoder-decoder with feature equalizations," in *Computer Vision–ECCV 2020: 16th European Conference, Glasgow, UK, August 23–28, 2020, Proceedings, Part II 16*, 2020: Springer, pp. 725-741, doi: https://doi.org/10.48550/arXiv.2007.06929.
- [31] C. J. Cao and Y. W. Fu, "Learning a sketch tensor space for image inpainting of man-made scenes," in *IEEE/CVF International Conference* on Computer Vision (ICCV), Montreal, QC, Canada, October 10-17, 2021 2021, Montreal, QC, Canada, 2022, pp. 14489-14498, doi: 10.1109/ICCV48922.2021.01424.
- [32] T. Ridnik et al., "Asymmetric loss for multi-label classification," in IEEE/CVF International Conference on Computer Vision (ICCV), Montreal, QC, Canada, October 10-17, 2021 2021, Montreal, QC, Canada, 2022, pp. 82-91, doi: 10.1109/ICCV48922.2021.00015.
- [33] S. Targ, D. Almeida, and K. J. a. p. a. Lyman, "Resnet in resnet: Generalizing residual architectures," 2016.
- [34] W. D. Zhang et al., "Context-aware image inpainting with learned semantic priors," *International Joint Conference on Artificial Intelligence*, 2021, doi: https://doi.org/10.48550/arXiv.2106.07220.
- [35] Z. L. Yi, Q. Tang, S. Azizi, D. Jang, and Z. Xu, "Contextual residual aggregation for ultra high-resolution image inpainting," in *IEEE/CVF* Conference on Computer Vision and Pattern Recognition (CVPR), Seattle, WA, USA, June 13-19, 2020 2020, Seattle, WA, USA: IEEE, pp. 7505-7514, doi: 10.1109/CVPR42600.2020.00753.
- [36] L. A. Gatys, A. S. Ecker, and M. Bethge, "Image style transfer using convolutional neural networks," in *Proceedings of the IEEE Conference* on Computer Vision and Pattern Recognition, 2016, pp. 2414-2423, doi: https://doi.org/10.1109/CVPR.2016.265.
- [37] J. Justin, A. Alexandre, and F. F. Li, "Perceptual losses for real-time style transfer and super-resolution," in *Computer Vision–ECCV 2016: 14th European Conference, Amsterdam, The Netherlands, October 11-14, 2016, Proceedings, Part II 14*, 2016: Springer, pp. 694-711, doi: https://doi.org/10.48550/arXiv.1603.08155.

- [38] K. Simonyan and A. Zisserman. "Very deep convolutional networks for large-scale image recognition." https://arxiv.org/abs/1409.1556.pdf (accessed.
- [39] M. Frid-Adar, I. Diamant, E. Klang, M. Amitai, J. Goldberger, and H. Greenspan, "GAN-based synthetic medical image augmentation for increased CNN performance in liver lesion classification," *Neurocomputing*, vol. 321, pp. 321-331, 2018, doi: https://doi.org/10.48550/arXiv.1803.01229.
- [40] Z. Ge, S. T. Liu, F. Wang, Z. M. Li, and J. Sun, "Yolox: Exceeding yolo series in 2021," arXiv preprint arXiv:.08430, 2021, doi: https://doi.org/10.48550/arXiv.2107.08430.
- [41] T.-Y. Lin et al., "Microsoft coco: Common objects in context," in Computer Vision–ECCV 2014: 13th European Conference, Zurich, Switzerlan, September 5-12, 2014, Proceedings, Zurich, Switzerland, September 6-12 2014, vol. Part V 13: Springer, pp. 740-755, doi: https://doi.org/10.48550/arXiv.1405.0312.
- [42] H. T. Zheng et al., "Image Inpainting with Cascaded Modulation GAN and Object-Aware Training," in Computer Vision–ECCV 2022: 17th European Conference, Tel Aviv, Israel, October 23–27, 2022, Proceedings, Part XVI, 2022: Springer, pp. 277-296, doi: https://doi.org/10.48550/arXiv.2203.11947.
- [43] X. Y. Huang et al., "The apolloscape dataset for autonomous driving," in Proceedings of the IEEE conference on Computer Vision and Pattern Recognition, 2018, pp. 954-960, doi: https://doi.org/10.48550/arXiv.1803.06184.
- [44] M. Cordts et al., "The cityscapes dataset for semantic urban scene understanding," in Proceedings of the IEEE conference on Computer Vision and Pattern Recognition, 2016, pp. 3213-3223, doi: https://doi.org/10.48550/arXiv.1604.01685.
- [45] S. Chen, A. Atapour-Abarghouei, and H. P. Shum, "HINT: High-quality INpainting Transformer with Mask-Aware Encoding and Enhanced Attention," *IEEE Trans. Multimedia*, pp. 1 - 12, 2024, doi: 10.1109/TMM.2024.3369897.
- [46] Z. Wang, E. P. Simoncelli, and A. C. Bovik, "Multiscale structural similarity for image quality assessment," in *Proceeding of 3th Asilomar Conference on Signals, Systems & Computers*, 2003, vol. 2: IEEE, pp. 1398-1402, doi: https://doi.org/10.1109/ACSSC.2003.1292216.
- [47] R. Zhang et al., "Autoremover: Automatic object removal for autonomous driving videos," in Proceedings of the AAAI Conference on Artificial Intelligence, 2020, vol. 34, no. 07, pp. 12853-12861, doi: https://doi.org/10.48550/arXiv.1911.12588.
- [48] A. Kuznetsova et al., "The open images dataset V4," Int. J. Comput. Vision, vol. 128, no. 7, pp. 1956-1981, 2020, doi: 10.1007/s11263-020-01316-z.
- [49] C.-Y. Wang, A. Bochkovskiy, and H.-Y. M. Liao, "YOLOv7: Trainable bag-of-freebies sets new state-of-the-art for real-time object detectors," in *Proceedings of the IEEE/CVF Conference on Computer Vision and Pattern Recognition*, 2022, pp. 7464-7475, doi: https://doi.org/10.48550/arXiv.2207.02696.
- [50] C. Q. Yu et al., "Lite-hrnet: A lightweight high-resolution network," in Proceedings of the IEEE/CVF conference on Computer Vision and Pattern Recognition, 2021, pp. 10440-10450, doi: https://doi.org/10.48550/arXiv.2104.06403.
- [51] B. L. Zhou, H. Zhao, X. Puig, S. Fidler, A. Barriuso, and A. Torralba, "Scene parsing through ade20k dataset," in *Proceedings of the IEEE conference on Computer Vision and Pattern Recognition*, 2017, pp. 633-641, doi: https://doi.org/10.1109/CVPR.2017.544.